<u> Property Advantages:</u>

- Lots ranging from 1,500 Sq Ft to 58,000 Sq Ft
- ⇒ Loading docks on site

MERLE NORMAN

⇒ Premium Location off of US 421

HARLAN, HARLAN COUNTY, KENTUCKY

36°48'51.6"N 83°18'58.7"W



Colby Kirk Executive Director 606.791.2378 colby@OneHarlan.com

Table of Contents

ACE

- 1. Aerial Map
- 2. Floor Plan
- 3. Interior Pictures
- 4. Details & Features
- 5. Regional Transportation Map
- 6. Data

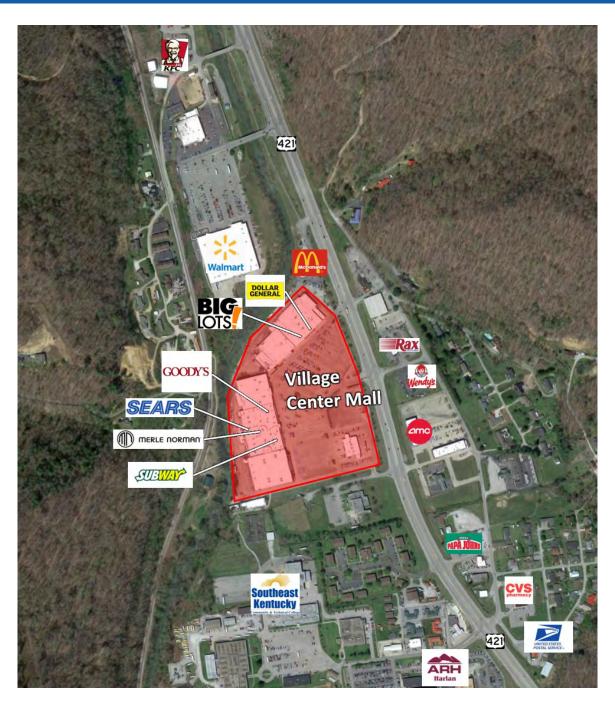
A public-private economic development partnership



1. Aerial Map

HARLAN, HARLAN COUNTY, KENTUCKY

36°48'51.6"N 83°18'58.7"W



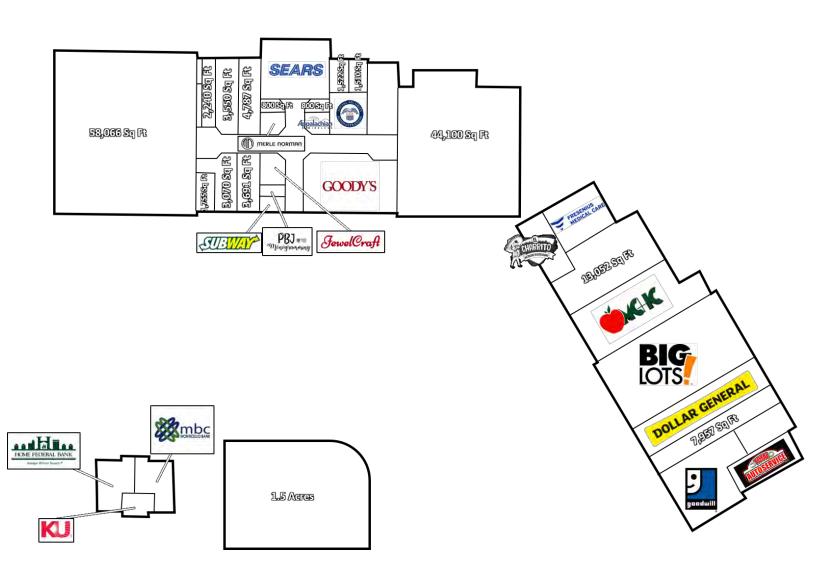




2. Floor Plan

HARLAN, HARLAN COUNTY, KENTUCKY

36°48'51.6"N 83°18'58.7"W








3. Interior Pictures

HARLAN, HARLAN COUNTY, KENTUCKY

36°48'51.6"N 83°18'58.7"W







4. Features & Details

HARLAN, HARLAN COUNTY, KENTUCKY

36°48'51.6"N 83°18'58.7"W

Features

- Move-in Ready
- Lots available from 1,500 to 58,000 Sq. Ft.
 - Easily accessible from highway
 - Ample parking on-site
- Perfect layout for retail or office space





In Excellent Condition

- Suitable for mixed-use development
- Located directly off of Harlan County's most trafficked highway
- Owners willing to sub-divide or combine available lots as necessary

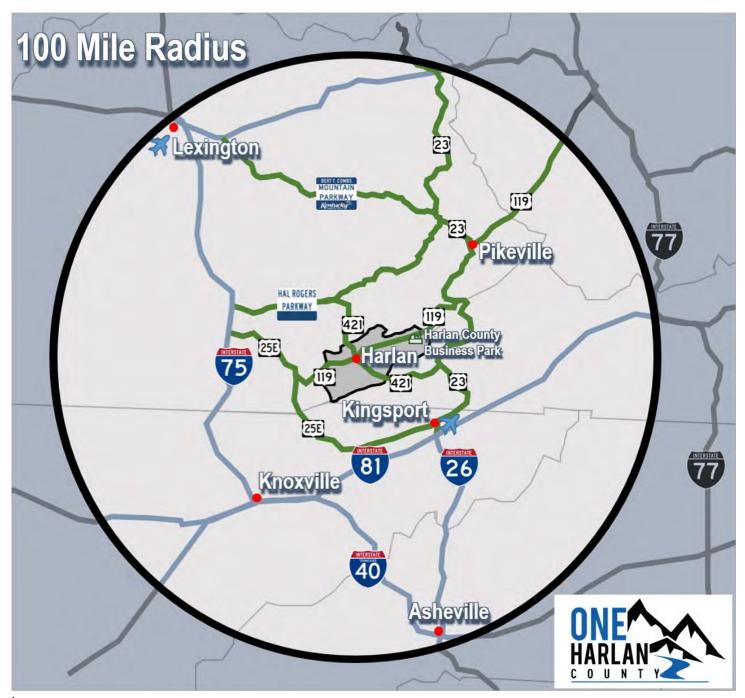




5. Regional Map

HARLAN, HARLAN COUNTY, KENTUCKY

36°48'51.6"N 83°18'58.7"W







6. Data

HARLAN, HARLAN COUNTY, KENTUCKY

36°48'51.6"N 83°18'58.7"W

GENERAL INFORMATION

Site Name:	Village Center Mall
Owner/Broker:	Darby Bennett
Address:	400 Village Center Road, Harlan, KY 40831
Telephone Num- ber:	606.791.2378
Ownership:	Privately Owned
Zoning:	Commercial
Square Footage:	130,427
Fire Suppres- sion:	Building is sprinkled throughout
100 Year Flood- plain:	No
Elevation:	1191 ft

TRANSPORTATION

Describe Highway Access:	Adjacent to US-421 (Divided four-lane)
Distance to Re- gional Airport:	Building is located 4.5 miles from Tucker- Guthrie Memorial Airport
Distance to Na- tional/ International Airport:	Tri-Cities Airport in King- sport, TN is 81 Miles from the site; McGhee-Tyson Airport in Knoxville, Tn is 115 miles from site

ELECTRIC Provider: Kentucky Utilities **Transmission Voltage** ?? to Location: **Distribution Voltage** ?? to Location: Secondary Voltage to ?? Location: Is Dual Feed Available ?? from 1 Substation: Is Dual Feed Available ?? from 2 Substations:

SEWER		
Provider:	Harlan Municipal Sewer	
Sewer Main Size	8″	
Is Use of Lift Required:	No	
Treatment Plant Type	Aerated Lagoon	
Treatment Plant Rated Capacity:	1.05 mgd	
Treatment Plant Ex- cess Capacity:	0.58 mgd	
WATER		
Provider:	Harlan Municipal Water	
Water Main Size:	12″	
Static Pressure:	??	
Residual Pressure:	??	
Flow Per Minute:	??	
Treatment Plant Rated Capacity:	2.9 mgd	
Treatment Plant Ex- cess Capacity:	1.7 mgd	
Lease/Sales		
Sales Price: Negotiable based on invest-		

ment and jobs created

NATURAL GAS

Provider:	Not Available
Gas Main Size	N/A
Distance in Feet from Building to Gas Main:	N/A
Gas Pressure:	N/A
Heat Value:	N/A

TELECOMMUNICATIONS

Local Exchange Carri- er:	AT&T
ASDL available from C.O. (Analog or Digi- tal):	Digital
C.O. on Fiber Ring:	??
Can Dual Service Be Provided from 2 C.O.s	Yes (Harlan Commu- nity TV)
Fiber Available:	??
Fiber Provider:	??
ISDN Available from C.O.:	??
Location of Closest Maior Carrier POP	??
PROTECTIVE	SERVICES

Fire Insurance	Class 4
Distance to Near- est Police Station:	Harlan County Sheriff's Office is 2.5 miles from site
Distance to Near- est Fire Station:	Harlan Fire Department is 2.5 miles from site
Distance to Near- est Hospital:	Appalachian Regional Healthcare is 0.8 miles from site